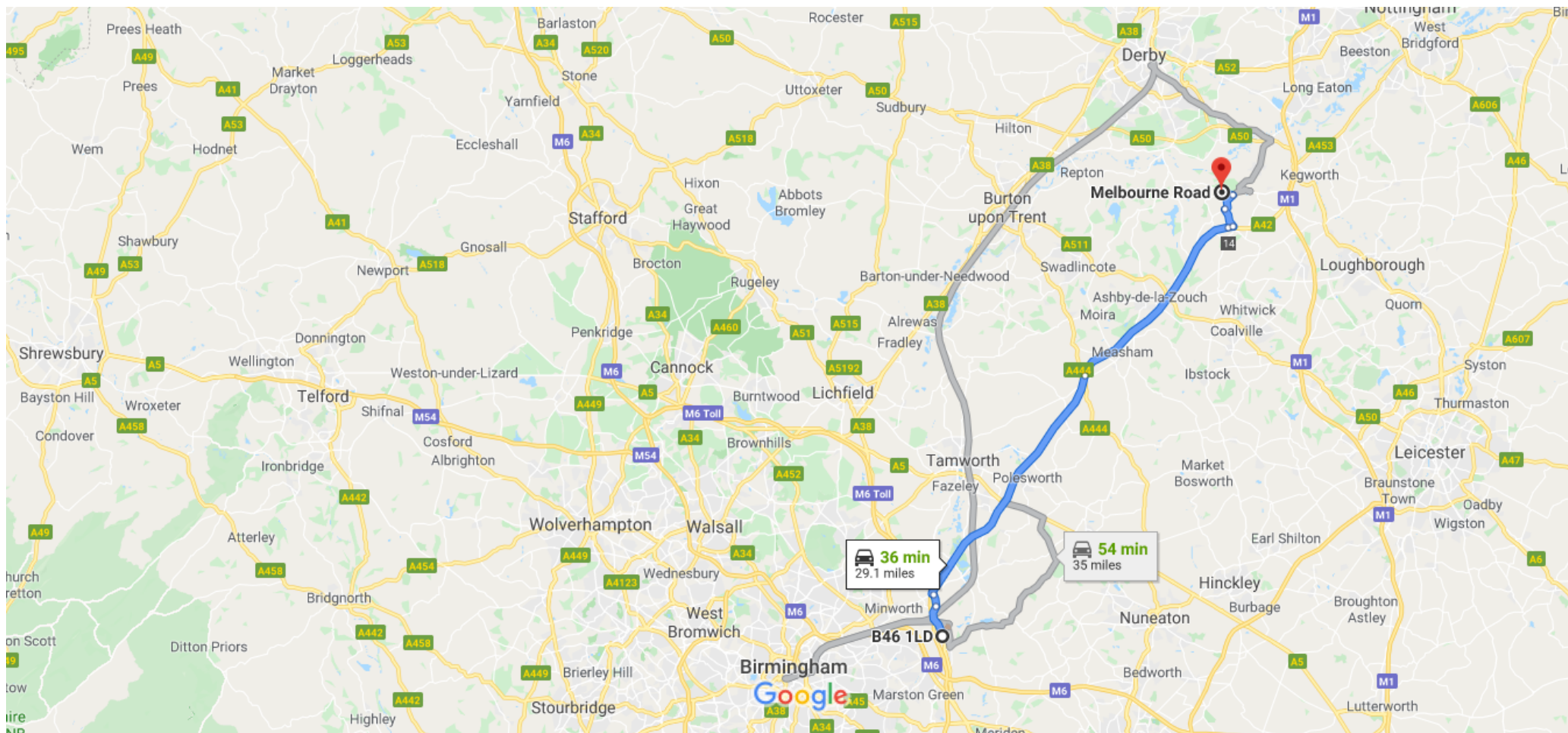




Coleshill, Birmingham B46 1LD to Melbourne Rd, Derby DE74 2RN

Drive 29.1 miles, 36 min



Map data ©2019 10 km

B46 1LD







Coleshill, Birmingham

- ↑ 1. Head north towards Lichfield Rd/A446

13 s (115 ft)




Take M42 and A42 to A453 in Leicestershire. Take exit 14 from A42

31 min (26.6 mi)

-  2. Turn left onto Lichfield Rd/A446
1.6 mi
-  3. At the roundabout, take the 2nd exit and stay on Lichfield Rd/A446
0.6 mi
-  4. At the roundabout, take the 4th exit onto the M42 slip road to M1/Nottingham/Burton upon Trent
0.7 mi
-  5. Merge onto M42
12.9 mi
-  6. Continue onto A42
10.6 mi
-  7. At junction 14, take the A453 exit to Castle Donington
0.3 mi

Continue on A453. Drive to Melbourne Rd

4 min (2.5 mi)

-  8. Turn left onto A453
1.0 mi
-  9. Turn right to stay on A453
0.9 mi
-  10. Turn left onto Melbourne Rd
0.6 mi

Melbourne Rd

Derby DE74 2RN

These directions are for planning purposes only.
You may find that construction projects, traffic,

25/10/2019

Coleshill, Birmingham B46 1LD to Melbourne Rd, Derby DE74 2RN - Google Maps

weather, or other events may cause conditions to differ from the map results, and you should plan your route accordingly. You must obey all signs or notices regarding your route.